







Looking northeast from 659 Church St.
Options B & C of the proposed installation will be visible from this location.





Looking northeast from 659 Church St.
Options B & C of the proposed installation will be visible from this location.


S-2B






Looking northeast from 659 Church St.
Options B & C of the proposed installation will be visible from this location.

S-2C





P-3





S-3B





Looking northeast from in front of 7 Sand Cherry Hill Ln.
Option C of the proposed installation will be visible from this location.

P-4





Looking northeast from in front of 7 Sand Cherry Hill Ln.
Option C of the proposed installation will be visible from this location.

S-4C





P-5





S-5A





S-5A
Monopine
8750.04





S-5B





Looking north from in front of 126 Menemsha Ln.
Option B of proposed installation will be visible from this location.

P-6






Looking north from in front of 126 Menemsha Ln.
Option B of proposed installation will be visible from this location.

S-6B






P-7





S-7A










S-7B





S-7C









S-8A









S-8B





Looking east from in front of 9 & 11 Eagle Ridge Dr.

Option A of the proposed installation will be partially visible from this location. Option B of the proposed installation will be visible from this location.

Distance from the photographic location to the proposed site is $650' \pm (Option A)$ and $1000' \pm (Option B)$

P-9

8750.04





Looking east from in front of 9 & 11 Eagle Ridge Dr.

Option A of the proposed installation will be partially visible from this location. Option B of the proposed installation will be visible from this location.

Distance from the photographic location to the proposed site is 650' ± (Option A) and 1000' ± (Option B)

S-9A

8750.04





Looking east from in front of 9 & 11 Eagle Ridge Dr.

Option A of the proposed installation will be partially visible from this location. Option B of the proposed installation will be visible from this location.

Distance from the photographic location to the proposed site is 650' \pm (Option A) and 1000' \pm (Option B)

S-9B

8750.04









S-10A





S-10A

Distance from the photographic location to the proposed site is $650' \pm (Option A)$ and $1000' \pm (Option B)$





S-10B





P-11





S-11A





S-11A Monopine 8750.04





S-11B









Looking east from in front of 6 Golden Eagle Ct.
Option A of the proposed installation will be partially visible from this location.

S-12A









S-13C









S-14A





S-14A Monopine 8750.04






S-14B

















Looking south from in front of 64 Colehamer Ave.

Option C of the proposed installation will be partially visible from this location.





Looking west from the entrance to Engelke Farms
Options B & C of the proposed installation will be visible from this location.





Looking west from the entrance to Engelke Farms
Options B & C of the proposed installation will be visible from this location.

S-17B





Looking west from the entrance to Engelke Farms
Options B & C of the proposed installation will be visible from this location.

S-17C





Looking west from Creek Rd. at the proposed access road location.

Options B & C of the proposed installation will be visible from this location.





Looking west from Creek Rd. at the proposed access road location.

Options B & C of the proposed installation will be visible from this location.

S-18B





Looking west from Creek Rd. at the proposed access road location.

Options B & C of the proposed installation will be visible from this location.

S-18C





Looking southwest from intersection of Rt. 2 and Creek Rd. Proposed installation will not be visible from this location.






Looking south from in front of 404 Brunswick Rd (Rt. 2) Proposed installation will not be visible from this location.





Looking southeast from intersection of Troy Country Club Rd. & Brunswick Rd, (Rt. 2). Proposed installation will not be visible from this location.





Looking east from intersection of Pinewoods Ave & Menemsha Ln. Proposed installation will not be visible from this location.









Looking east from Troy Country Club Rd and Pinewoods Ave. Proposed installation will not be visible from this location.





Looking northeast from in front of 3 & 4 Sand Cherry Hill Ln. Proposed installation will not be visible from this location.





Looking northeast from in front of 6 Sand Cherry Hill Ln. Proposed installation will not be visible from this location.





Looking northeast from in front of 9, 11, 12 Sand Cherry Hill Ln. Proposed installation will not be visible from this location.





Looking north from intersection of Creek Rd. and CR 130. Proposed installation will not be visible from this location.





Looking southeast from intersection of Eagle Ridge Dr. & Pinewoods Ave Proposed installation will not be visible from this location.



